
Foraging Assemblages

Volume 1





Foraging Assemblages

Volume 1

Edited by Dušan Borić, Dragana Antonović, and Bojana Mihailović The NOMIS Foundation provided a grant in support of preparation and publication of this book



Publishers

Serbian Archaeological Society, Belgrade, Republic od Serbia The Italian Academy for Advanced Studies in America, Columbia University, New York, USA

For Publishers Adam Crnobrnja David Freedberg

Edited by

© Dušan Borić, Dragana Antonović, Bojana Mihailović 2021

This publication is in copyright. No reproduction of any part may take place without the written permission of the authors.

First published 2021

Peer-reviewed by Pablo Arias Nuno Bicho Clive Bonsall Dušan Borić Chantal Conneller Emanuela Cristiani Vesna Dimitrijević Federica Fontana Ole Grøn Judith Grünberg Lars Larsson Dušan Mihailović Nicky Millner

T. Douglas Price Rick Schulting

Robert Whallon

Copy-editing and proof-reading Hannah Elmer Dušan Borić

Design Dušan Pavlić

Index compiled by Mia Borić Dušan Borić

Desktop publishing Marko Huber

Print run 400

Printed by Publikum

ISBN 978-86-80094-14-4 978-86-80094-16-8 CIP - Каталогизација у публикацији Народна библиотека Србије, Београд

903(4)"632/633"(082) 902.2(4)(082)

FORAGING Assemblages. Vol. 1 / edited by Dušan Borić, Dragana Antonović, and Bojana Mihailović. - Belgrade : Serbian Archaeological Society ; New York : The Italian Academy for Advanced Studies in America, Columbia University, 2021 (Belgrade : Publikum). - XLII, 351 str. : ilustr. ; 29 cm

"Foraging Assemblages represents the publication of the proceedings of the Ninth International Conference on the Mesolithic in Europe, held in Belgrade in September 14- 18, 2015." --> Preface. - Tekst štampan dvostubačno. - Tiraž 400. - Preface: str. XXV-XXX. - Napomene i bibliografske reference uz tekst. - Bibliografija uz svaki rad.

ISBN 978-86-80094-14-4 (SAS) ISBN 978-86-80094-16-8 (niz)

- 1. Borić, Dušan, 1973- [уредник] 2. Antonović, Dragana, 1960- [уредник] 3. Mihailović, Bojana, 1963- [уредник]
- а) Археолошка налазишта, праисторијска -- Европа -- Мезолит -- Зборници б) Археолошка истраживања -- Европа -- Зборници

COBISS.SR-ID 34449929

A CIP record of this book is available from the National Library of Serbia, Belgrade

Front Cover Illustration: Sculpted sandstone boulder named 'Chronos' (inv. no. 5) from Lepenski Vir (National Museum in Belgrade) Back Cover Illustration: Lepenski Vir during excavations (Photograph courtesy of Alan McPherron)

VOLUME I

	List of Contributors	ix
	Preface	XXV
	The Danube Gorges Mesolithic: The first fifty years (Dušan Borić)	xxvi
Tran	sitions – Beginnings	1
1	Introduction: Transitions – Beginnings (Dušan Mihailović and Robert Whallon)	3
2	Transition and tradition: Lithic variability in the cave of Vlakno, Croatia (Dario Vujević and Mario Bodružić)	5
3	Workspace organization of a Final Palaeolithic hunter-gatherer camp (Anton A. Simonenko and Olesya I. Uspenskaya Aleksandrova)	12
4	The problem of the Palaeolithic to Mesolithic transition on the Upper and Middle Don River (central Russia) (<i>Alexander N. Bessudnov and Alexander A. Bessudnov</i>)	20
5	Early Holocene human adaptation and palaeoenvironment of the north-western Caucasus (Elena V. Leonova, Olesya I. Uspenskaya, Natalia V. Serdyuk, Elena A. Spiridonova, Alexey S. Tesakov, Elena V. Chernysheva, Pavel D. Frolov, and Elena V. Syromyatnikova)	29
6	Early Mesolithic of northern Bohemia: 2015 excavations (Jiří Svoboda)	36
7	The last hunter-gatherers of South Arabia: A review of the Terminal Pleistocene and Early Holocene archaeological record (<i>Yamandú Hieronymus Hilbert</i>)	45
Colo	nization	53
8	Introduction: Colonization	55
9	First Mesolithic occupations at high altitudes in Vercors (Isère, France): The case studies of Les Coins I, Roybon, and Gerland (<i>Alexandre Angelin and Régis Picavet</i>)	57
10	The Mesolithic site of Borovskoye 2 in light of the Pre-Boreal habitation in Karelia (Sergey Lisitsyn, Alexey Tarasov, Nataliya Tsvetkova, and Stanislav Belsky)	64
11	The Mesolithic of Fontanella rockshelter (Vilafranca, eastern Mediterranean Iberia) and the last huntersgatherers of northern Valencian country (<i>Dídac Román, Inés Domingo, and Jordi Nadal</i>)	74
Lanc	Iscapes	83
12	Introduction: Landscapes (Dušan Borić)	85
13	The missing landscapes and territories of Mesolithic Portugal (Ana Cristina Araújo and Ana Maria Costa)	88
14	A comparative perspective on Mesolithic assemblages from different landscapes in Bohemia (Katarína Kapustka, Jan Eigner, and Matthew Walls)	94
15	The Early Mesolithic of the Piave River basin: Mountain tops, riverbanks, and seashores? (Federica Fontana, Davide Visentin, and Stefano Bertola)	102
16	Integrating communities and landscape: A wetland perspective from the Lower Rhine area (Luc W. S. W. Amkreutz)	110

iv Contents

17	Tracing raw materials: Procurement strategies and movements in the Early Mesolithic, a case study from Larvik, south-eastern Norway (<i>Guro Fossum</i>)	118
18	Local or imported? Tracking the provenance of flint raw materials of the Mesolithic habitants of Estonia and northern Latvia with the help of geochemical methods (<i>Kristiina Johanson, Aivar Kriiska, Jaan Aruväli, Peeter Somelar, Kaarel Sikk, and Liina Sepp</i>)	123
19	The Upper Dee Tributaries Project: Finding the Mesolithic in the mountains of Scotland (Shannon M. Fraser, Gordon Noble, Graeme Warren, Richard Tipping, Danny Paterson, Wishart Mitchell, Ann Clarke, and Caroline R. Wickham-Jones)	129
20	Surviving Doggerland (Caroline R. Wickham-Jones)	135
21	A Mesolithic moment in time: The Drumnaglea Cache (Peter Woodman† and Sarah Close)	142
22	Transient campsites, logistic campsites, and the cumulative taphonomy of Malham Tarn site A: A persistent place in the northern Pennines (<i>William A. Lovis and Randolph E. Donahue</i>)	148
Settl	ement	157
23	Introduction: Settlements, dwellings, pits, and middens – still very far from a theory of everything! (Ole Grøn and Nuno Bicho)	159
24	Of space and time: The non-midden components of the Cabeço da Amoreira Mesolithic shell mound (Muge, central Portugal) (João Cascalheira, Nuno Bicho, Célia Gonçalves, Daniel García-Rivero, and Pedro Horta)	162
25	Looking for the 'Asturian' dwelling areas: New data from El Alloru and Sierra Plana de la Borbolla (Asturias, Spain) (Pablo Arias, Miriam Cubas, Miguel Ángel Fano, Esteban Álvarez-Fernández, Ana Cristina Araújo, Marián Cueto, Patricia Fernández Sánchez, Eneko Iriarte, Inés L. López-Dóriga, Sara Núñez, Christoph Salzmann, Carlos Duarte, Felix Teichner, Luis C. Teira, and Paloma Uzquiano)	169
26	Habitation areas in Asturian shell middens and site formation processes: Mazaculos II cave (La Franca, Asturias, northern Iberia) and the new sites of El Total III and El Mazo (Manuel R. González Morales)	177
27	Mesolithic settlement patterns and occupation of central and eastern Cantabria (Spain) (Mercedes Pérez-Bartolomé)	184
28	Domestic life by the ocean: Beg-er-Vil, c. 6200–6000 cal BC (Grégor Marchand and Catherine Dupont)	191
29	Mesolithic pit-sites in Champagne (France): First data, key issues (Nathalie Achard-Corompt, Emmanuel Ghesquiere, Christophe Laurelut, Charlotte Leduc, Arnaud Remy, Isabelle Richard, Vincent Riquier, Luc Sanson, and Julia Wattez)	198
30	Some observations on the archaeological record of the (Late) Mesolithic in the northern Netherlands (Marcel J. L. Th. Niekus)	202
31	Life on the lake edge: Mesolithic habitation at Star Carr (Nicky Milner, Chantal Conneller, Barry Taylor, Mike Bamforth, Julian C. Carty, Shannon Croft, Ben Elliott, Becky Knight, Aimée Little, Harry K. Robson, Charlotte C. A. Rowley, and Maisie Taylor)	210
32	Late Mesolithic shallow pithouse from Sąsieczno 4 (central Poland) (Grzegorz Osipowicz)	216
33	Mesolithic complexes on the right bank of the Vyatka River (the middle Volga Basin) (<i>Tatyana Gusentsova</i>)	223
34	Mesolithic hearth-pits and cooking-pits in western Sweden and south-eastern Norway: When, where, how, and a bit about why (Robert Hernek)	227
35	Mesolithic 'ghost' sites and related Stone Age problems with lithics (Ole Grøn and Hans Peeters)	233
36	Sømmevågen. A Late Mesolithic–Early Neolithic settlement complex in south-western Norway: Preliminary results (<i>Trond Meling, Hilde Fyllingen, and Sean D. Denham</i>)	240
37	Mesolithic settlement on Utsira, western Norway: Mesolithic hunter-gatherers in transition as reflected by dwellings and site patterns (<i>Arne Johan Nærøy</i>)	246
38	Mesolithic dwellings from Motala, Sweden (Ann Westermark)	252

Contents v

Regior	nal Identities	259
39	Introduction: Regional identities (Rick Schulting)	261
40	Holocene foraging in the Dinaric Alps: Current research on the Mesolithic of Montenegro (Dušan Borić, Emanuela Cristiani, Ljiljana Đuričić, Dragana Filipović, Ethel Allué, Zvezdana Vušović-Lučić, and Nikola Borovinić)	264
41	New perspectives on the Mesolithic of the Sado Valley (southern Portugal): Preliminary results of the SADO MESO project (Pablo Arias, Mariana T. Diniz, Ana Cristina Araújo, Ángel Armendariz, and Luis C. Teira)	274
42	The 'Asturian' and its neighbours in the twenty-first century: Recent perspectives on the Mesolithic of northern Spain (Pablo Arias, Esteban Álvarez-Fernández, Miriam Cubas, Miguel Ángel Fano, María J. Iriarte-Chiapusso, Mercedes Pérez Bartolomé, and Jesús Tapia)	281
43	The Mesolithic in the northwest of the Iberian Peninsula (Galicia, Spain): The state of art (Eduardo Ramil Rego, Natividad Fuertes Prieto, Carlos Fernández Rodríguez, Eduardo González Gómez de Agüero, and Ana Neira Campos)	289
44	The last foragers in the north-east of the Iberian Peninsula: New evidence of human occupation during the seventh/sixth millennia cal BC (<i>Antoni Palomo, Igor Bodganovic, Raquel Piqué, Rafel Rosillo, Xavier Terradas, Marta Alcolea, Marian Berihuete, and Maria Saña</i>)	295
45	The Late Mesolithic of the south-western coast of Portugal: The lithic industry of Vale Marim I in focus (Joaquina Soares, Niccolò Mazzucco, and Carlos Tavares da Silva)	301
46	The temporality of the Mesolithic in southern France (Thomas Perrin)	308
47	Re-evaluating the old excavation from Pinnberg, Germany (Daniel Groß, Steffen Berckhan, Nadine Hauschild, Anna-Lena Räder, and Anne Sohst)	312
48	Exploring early Ertebølle: Results of preliminary assessments at a submerged site in the Kiel Bay (Baltic Sea, Germany) and its potential (<i>Julia Goldhammer, Annika B. Müller, Laura Brandt, Steffen Wolters, and Sönke Hartz</i>)	318
49	Identifying regional practices in cave use during the Mesolithic in south-western Britain (Caroline Rosen)	324
50	About time for the Mesolithic near Stonehenge: New perspectives from Trench 24 at Blick Mead, Vespasian's Camp, Amesbury (<i>David Jacques, Tom Lyons, Barry Bishop, and Tom Phillips</i>)	330
51	Secrets of Blue Maiden: The archaeology of a virgin island in the Baltic Sea (Kenneth Alexandersson, Anna-Karin Andersson, and Ludvig Papmehl-Dufay)	337
52	Mesolithic site locations in the river valleys of Karelia, west of Ladoga Lake, Russia (Hannu Takala, Mark. M. Shakhnovich, Aleksey Yu. Tarasov, and Anssi Malinen)	345
VOLU	JME II	
People	in Their Environment	355
53	Introduction: People in their environment (Clive Bonsall and Vesna Dimitrijević)	357
54	Late Glacial to Early Holocene environs and wood use at Lepenski Vir (Ethel Allué, Dragana Filipović, Emanuela Cristiani, and Dušan Borić)	359
55	Plant use at the Mesolithic site of Parque Darwin (Madrid, Spain) (Marian Berihuete Azorín, Marta Alcolea Gracia, Raquel Piqué i Huerta, and Javier Baena Preysler)	367
56	A tale of foxes and deer, or how people changed their eating habits during the Mesolithic at Vlakno cave (Croatia) (Siniša Radović, Victoria Pía Spry-Marqués, and Dario Vujević)	374
57	Coastal resource exploitation patterns and climatic conditions during the Early Mesolithic in the Cantabrian region (northern Iberia): Preliminary data from the shell midden site of El Mazo (Asier García-Escárzaga, Igor Gutiérrez-Zugasti, David Cuenca-Solana, Adolfo Cobo, and Manuel R. González-Morales)	382

vi Contents

58	How 'marine' were coastal Mesolithic diets? (Rick J. Schulting)	389
59	The seasonality of hunting during the Mesolithic in southern Scandinavia (Ola Magnell)	398
60	Incremental growth line analysis of the European oyster (<i>Ostrea edulis</i> , Linnaeus, 1758) from the kitchen midden at Eskilsø, Denmark (<i>Harry K. Robson, Søren A. Sørensen, Eva M. Laurie, and Nicky Milner</i>)	404
61	Skellerup Enge: Evidence for a distinctive subsistence economy in western Denmark during the early Ertebølle (Kenneth Ritchie, Søren H. Andersen, and Esben Kannegaard)	410
62	Hunting beyond red deer: Exploring species patterning in Early Mesolithic faunal assemblages in Britain and north-western Europe (<i>Nick J. Overton</i>)	416
63	Size estimations of sturgeons (<i>Acipenseridae</i>) from the Mesolithic-Neolithic Danube Gorges (<i>Ivana Živaljević</i> , <i>Igor V. Askeyev</i> , <i>Dilyara N. Shaymuratova</i> (<i>Galimova</i>), <i>Oleg V. Askeyev</i> , <i>Sergey P. Monakhov</i> , <i>Dušan Borić</i> , <i>and Sofija Stefanović</i>)	422
Tech	nology	429
64	Introduction: Technology (Federica Fontana, Emanuela Cristiani, and Dušan Mihailović)	431
65	Couteaux de Rouffignac: A new insight into an old tool (Davide Visentin, Sylvie Philibert, and Nicolas Valdeyron)	434
66	The lithic assemblage of the Mesolithic station of Alp2 (pre-alpine mountain range of Chartreuse, northern French Alps): Preliminary data (<i>Jocelyn Robbe</i>)	440
67	The First and Second Mesolithic of La Grande Rivoire (Vercors range, Isère, France): A diachronic perspective on lithic technology (<i>Alexandre Angelin, Thomas Perrin, and Pierre-Yves Nicod</i>)	444
68	Techno-functional approach to a technological breakthrough: The Second Mesolithic of Montclus rockshelter (Gard, France) (Elsa Defranould, Sylvie Philibert, and Thomas Perrin)	452
69	The late microblade complexes and the emergence of geometric microliths in north-eastern Iberia (Dídac Román, Pilar García-Argüelles, Jordi Nadal, and Josep Maria Fullola)	457
70	Mesolithic raw material management south of the Picos de Europa (northern Spain) (Diego Herrero-Alonso, Natividad Fuertes-Prieto, and Ana Neira-Campos)	464
71	New perspectives on Mesolithic technology in northern Iberia: Data from El Mazo shell midden site (Asturias, Spain) (<i>Natividad Fuertes-Prieto, John Rissetto, Igor Gutiérrez-Zugasti, David Cuenca-Solana, and Manuel R. González Morales</i>)	470
72	The conical core pressure blade concept: A Mesolithic chaîne opératoire (Tuija Rankama and Jarmo Kankaanpää)	476
73	Middle and Late Mesolithic microblade technology in eastern Norway: Gradual development or abrupt change? (Svein Vatsvåg Nielsen and Torgeir Winther)	482
74	Shaori II: An obsidian workshop in Javakheti, Georgia (Dimitri Narimanishvili, Petranka Nedelcheva, and Ivan Gatsov)	490
75	Finding, shaping, hiding: Caching behaviour in the Middle Mesolithic of south-eastern Norway (Lucia Uchermann Koxvold)	495
76	Hafting flake axes: Technological and functional aspects of an assemblage from north-western Norway (John Asbjørn Havstein)	499
77	Quantifying Irish shale Mesolithic axes/adzes (Bernard Gilhooly)	505
78	Technology of osseous artefacts in the Mesolithic Danube Gorges: The evidence from Vlasac (Serbia) (Emanuela Cristiani and Dušan Borić)	512
79	Antler in material culture of the Iron Gates Mesolithic (Selena Vitezović)	520
80	Tools made from wild boar canines during the French Mesolithic: A technological and functional study of the collection from Le Cuzoul de Gramat (France) (<i>Benjamin Marquebielle and Emmanuelle Fabre</i>)	526

<i>c</i>	• •
Contents	V11
Contents	VII

81	Lost at the bottom of the lake. Leister prongs from the Early and Middle Mesolithic (Lars Larsson, Björn Nilsson, and Arne Sjöström)	535
82	Late Glacial and Early Holocene osseous projectile weaponry from the Polish Lowlands: The case of a point from Witów (<i>Justyna Orłowska</i>)	540
Social	Relations, Communication, Mobility	547
83	Introduction: Social relations, communication, mobility (Chantal Conneller)	549
84	Role of personal ornaments: Vlakno cave (Croatia) (Barbara Cvitkušić and Dario Vujević)	551
85	Marine shells as grave goods at S'Omu e S'Orku (Sardinia, Italy) (Emanuela Cristiani, Rita T. Melis, and Margherita Mussi)	558
86	Visual information in Cabeço da Amoreira, Muge (Portugal): Shell adornment technology (Lino André and Nuno Bicho)	567
87	Neighbours on the other side of the sea: Late Mesolithic relations in eastern Middle Sweden (<i>Jenny Holm</i>)	574
88	Sedentary hunters, mobile farmers: The spread of agriculture into prehistoric Europe (T. Douglas Price, Lars Larsson, Ola Magnell, and Dušan Borić)	579
Rites a	and Symbols	585
89	Introduction: Rites and Symbols (Judith M. Grünberg and Lars Larsson)	587
90	A portable object in motion – Complex layers of meaning embedded in an ornamented sandstone-object from the Late Mesolithic site of Brunstad (Norway) (<i>Almut Schülke</i>)	590
91	Net patterns in Mesolithic art of north-western Europe (Tomasz Płonka)	595
92	Protective patterns in Mesolithic art (Peter Vang Petersen)	602
93	Mesolithic engraved bone pins: The art of fashion at Téviec (Morbihan, France) (Éva David)	610
94	Final destruction and ultimate humiliation of an enemy during the Mesolithic of southern Scandinavia (<i>Erik Brinch Petersen</i>)	619
95	Archaeological remains of Mesolithic funerary rites and symbols (Judith M. Grünberg)	622
96	Buried side by side: The last hunter-gatherers of the south-western Iberian Peninsula through the lens of their mortuary practices (<i>Rita Peyroteo-Stjerna</i>)	629
97	Depositions of human skulls and cremated bones along the River Motala Ström at Strandvägen, Motala (Fredrik Molin, Sara Gummesson, Linus Hagberg, and Jan Storå)	637
98	Human–animal symbolism within a ritual space in the Mesolithic wetland deposit at Kanaljorden, Motala (Fredrik Hallgren, Sara Gummesson, Karin Berggren, and Jan Storå)	644
99	What are grave goods? Some thoughts about finds and features in Mesolithic mortuary practice (<i>Lars Larsson</i>)	649
100	Mesolithic companions: The significance of animal remains within Mesolithic burials in Zvejnieki and Skateholm (<i>Aija Macāne</i>)	655
101	Pit or grave? 'Emptied' graves from the cemetery at Dudka, Masuria, north-eastern Poland (Karolina Bugajska)	660
102	Beware of dogs! Burials and loose dog bones at Dudka and Szczepanki, Masuria, north-eastern Poland (Witold Gumiński)	668
103	Shamans in the Mesolithic? Re-analysis of antler headdresses from the North European Plain (Markus Wild)	678
104	Birds in ritual practice of eastern European forest hunter-gatherers (Ekaterina Kashina and Elena Kaverzneva)	685

Trans	ransitions – Endings	
105	Transitions – Endings: Introduction (T. Douglas Price)	695
106	Modelling the empty spaces: Mesolithic in the micro-region of central Serbia (Vera Bogosavljević Petrović and Andrej Starović)	699
107	How North Iberia was lost? The Early Neolithic in Cantabrian Spain (Miguel Ángel Fano and Miriam Cubas)	706
108	Debating Neolithization from a Mesolithic point of view: The Sado Valley (Portugal) experience (Mariana Diniz, Pablo Arias Cabal, Ana Cristina Araújo, and Rita Peyroteo-Stjerna)	713
109	The Caucasian route of Neolithization in the Pontic-Caspian region (Alexander Gorelik, Andrej Tsybriy, and Viktor Tsybriy)	720
110	The Late Mesolithic and Early Neolithic of the Kama region, Russia: Aspects of the Neolithization process (Evgeniia Lychagina)	727
111	The Late Mesolithic in western Lesser Poland: Spectators or participants in the Neolithization? (Marek Nowak, Mirosław Zając, and Justyna Zakrzeńska)	733
112	Wetland sites in a dry land area. A survey for Late Mesolithic and Early Neolithic sites in and around the Zwischenahner Meer Lake, Germany (Svea Mahlstedt)	740
113	Forager-farmer contacts in the Scheldt Basin (Flanders, Belgium) in the late sixth-early fifth millennia BC: Evidence from the site of Bazel-Sluis (<i>Erwin Meylemans, Yves Perdaen, Joris Sergant, Jan Bastiaens, Koen Deforce, Anton Ervynck, and Philippe Crombé</i>)	746
114	Ritual continuity between the Late Mesolithic Ertebølle and Early Neolithic Funnel Beaker cultures (Søren Anker Sørensen)	750
115	Continuity and change: hunters and farmers in the Mesolithic-Neolithic transition, Östergötland, eastern middle Sweden (<i>Tom Carlsson</i>)	756
116	The Mesolithic-Neolithic transition in South Norway: Cylindrical blade technology as an indicator of change (<i>Dag Erik Færø Olsen</i>)	763
Repre	esenting and Narrating the Mesolithic	771
117	Introduction: Representing and Narrating the Mesolithic (Nicky Milner)	773
118	Mesolithic movie stars: Analyzing rare film archives of the Muge excavations from the early twentieth century (Ana Abrunhosa and António H. B. Gonçalves)	776
119	Elusive, perplexing, and peculiar? Presenting the Mesolithic to twenty-first century audiences (Don Henson)	785
120	Public perceptions and engagement with the Jomon and the Mesolithic (Don Henson)	789
121	Building Mesolithic: An experimental archaeological approach to Mesolithic buildings in Ireland (Graeme Warren)	796
Index		805

45. The Late Mesolithic of the south-western coast of Portugal: The lithic industry of Vale Marim I in focus

Joaquina Soares, Niccolò Mazzucco, and Carlos Tavares da Silva

In this paper, we present a synthesis of the technological and functional patterns (micro-wear analysis) of the chert knapped industry from the Late Mesolithic site of Vale Marim I. The site is located directly on the cliff of the Atlantic shore, close to the harbour of Sines. The results of the lithic assemblage study are discussed in the wider context of the Late Mesolithic of the south-western coast of Portugal in order to shed light on the subsistence marine adaptations and on the complex hunter-gatherer social organization during the period immediately preceding the appearance of the food-producing economy and domestic mode of production.

Keywords: Late Mesolithic, Portuguese south-western coast, lithic industry, micro-wear analysis, marine adaptations

The regional context

Settlement pattern of the Late Mesolithic on the southwestern coast of Portugal

On the south-western coast of Portugal one finds evidence of hunter-gatherer societies (Soares 1995, 1996; Soares and Tavares da Silva 2004; Soares *et al.* 2005–2007) characterized by broad-spectrum subsistence strategies and a logistical mobility pattern (*sensu* Binford 1980) around the mid-seventh to the mid-sixth millennium cal BC (*c.* 6500 to 5500 cal BC). Their settlement system was constituted of base camps and small, seasonal multi-layered sites (Fig. 45.1).

1. Large base camps, such as Vale Marim I, Samouqueira I, and Fiais, probably occupied all year round. Samouqueira I and Vale Marim I are located on the Atlantic shore, perched on cliffs of schists from the Carboniferous basement and overhanging the ocean, but during the transition to the Middle Holocene (Fig. 45.1) they faced a large coastal plain approximately a kilometre wide, now submerged by the Flandrian transgression (Dias *et al.* 1997; Vanney and Mougenot 1981). Fiais is located about 10 km away from the modern coastline, on a stream bank tributary of the Mira River, in the innermost fluvial sector of the Mira Basin, probably with tidal influence.

The acidity of sediments has not allowed the preservation of organic remains at Vale Marim I (except for charcoal and teeth of *Sparus aurata*), but at the contemporaneous sites of Samouqueira I and Fiais, fauna assemblages were preserved. Both sites contained land mammals, fish, and shellfish remains. At Samouqueira I, mammals were represented by *Cervus elaphus*, *Sus scrofa*, *Bos primigenius*, *Lepus capensis*, *Vulpes vulpes*, and *Canis lupus*

familiaris (?). Based on their weight, terrestrial mammal remains constitute about 8.7 percent, fish remains 1.3 percent, and shellfish 90 percent of the sample (Soares 1996). The marine invertebrate fauna in the sample was constituted mainly by mussels (Mytillus sp.) at 40 percent, followed by whelks (Thais haemastoma) at 28 percent, limpets (Patella sp.) at 26 percent, and cockles (Cerastoderma edule) at 4 percent, with a residual presence of small marine gastropods, Paracentrotus lividus and Pollicipes cornucopia (Soares 1996, Table 3).

The faunal record of Fiais included the same marine molluscs species present at Samouqueira I and also oyster shells, more adapted to estuarine environment. There were also fish bones and a very dense bone dump with several thousand terrestrial mammal specimens: red deer (Cervus elaphus) at 70 percent, wild boar (Sus scrofa ferus) at 14 percent, roe deer (Capreolus capreolus) at 10 percent, and auroch (Bos primigenius) at 6 percent (González Morales and Arnaud 1990; Rowley-Conwy 2015). These faunal assemblages highlight the practice of hunting (that might have occurred mainly in autumn and winter, from October to March), fishing, and shellfish harvesting, practiced probably in summer and springtime.

2. Small and seasonal multi-layered sites, such as Montes de Baixo (Tavares da Silva and Soares 1997) and Castelejo (Soares and Tavares da Silva 2003, 2004), with shell middens of mass captures of shellfish (no remains of mammals, fish, or birds). In those temporary campsites, task groups returned recurrently to exploit resources possibly brought back to the base camp for consumption and/or storage. At Armação Nova (Algarve), an embedded strategy of shellfish gathering and flint exploitation of the Lower

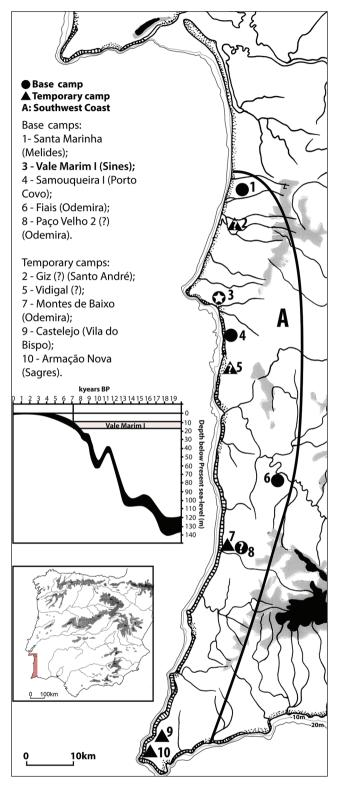


Fig. 45.1. Distribution of the main Late Mesolithic sites along the south-western coast of Portugal and probable sea levels during the Mesolithic occupation of Vale Marim I, inferred from the curve of sea level fluctuations proposed for the Portuguese continental shelf over the past 18,000 years after Dias *et al.* (1997).

Jurassic limestones from the Cabo de São Vicente outcrop has been recognized (Soares *et al.* 2005–2007; Ribeiro and Terrinha 2005–2007, 2007).

The Mesolithic broad-spectrum economy created a stable and reliable subsistence strategy based on a large diversity of food resources, big and small, high-ranked and low-ranked prey items (Soares 2013, Fig. 4), and further enlarged by logistical exploitation of the territory. Besides, increasing sedentarization and associated demographic increase might have created problems for a stability of the economic system. Late Mesolithic hunter-gatherers could further intensify their economic base by means of storage, which might have been applied to smoked and salted fish and to other low-risk storable foods, such as acorns of Quercus ilex and pine nuts of Pinus pinea, available in autumn and winter (October-January). Thus, Late Mesolithic costal groups reorganized their foraging tactics and technology in association with a supposed increasing reliance on stored foods. They were beginning to think of the advantages of the delayed return of human labour (Testart 1982).

Lithic industry

The lithic assemblage composition and characteristics differ notably depending on the site type and its function within the settlement system:

- 1. The temporary campsites, with a narrow range of exploited resources, display low artefact densities and expediently organized lithic assemblages constituted by cobble tools and flakes from non-siliceous raw materials available locally.
- 2. In the base camps, where a broader range of activities were carried out in accordance with a more complex subsistence strategy (*i.e.* hunting + fishing + shell-fish-gathering + storage), more 'curated' procedures of raw material procurement and lithic artefacts have been documented.

Along the Alentejo littoral the main mineral resources being exploited were poor quality cherts from the acid siliceous-volcanic complex of Cercal. The lithic technology corresponds to a laminar knapping method (mostly *Montbani* style) directed towards the manufacture of geometric microlithic tools (mainly trapezes and occasionally triangles) by the microburin technique.

South-western coast as a diverse marine ecosystem: Fishing in the Late Mesolithic

There is a dominant rocky seabed that generates a greater diversity of habitats than the sandy substrates. The Mira Estuary provides shelter and feeding conditions for spawning and first stages of growth of juveniles of many species. Some watercourses, like Ribeiras de Melides, Azinhal, Seixe, and Aljezur would have small active estuaries in the Mesolithic (Freitas 2012; Freitas *et al.* 2003)

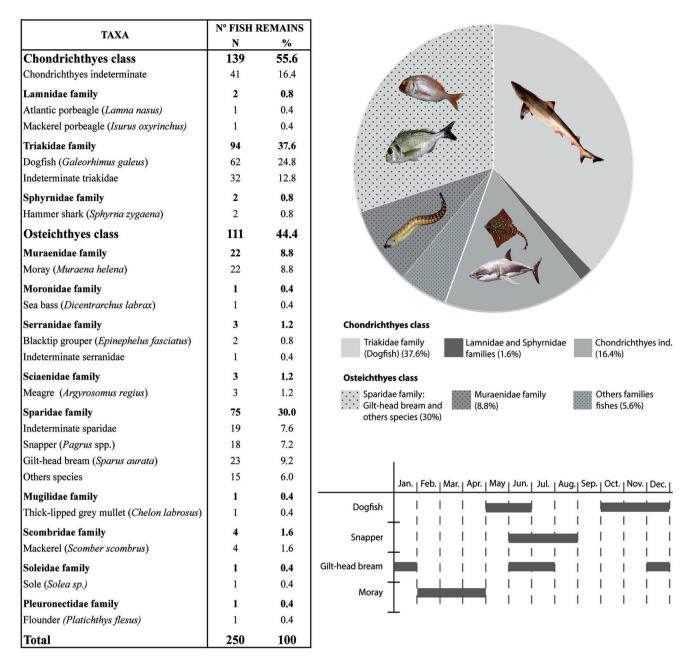


Fig. 45.2. Ichthyological fauna from the Late Mesolithic site of Samouqueira I (Sines). Taxonomic classification after Sónia Marques-Gabriel (2015).

that contributed positively to biodiversity and biological productivity of this littoral. Atmospheric circulation in summer provides the upwelling of cold and nutrient-rich waters along the coast.

The diversity and year-round availability of fish on the south-western coast (Fig. 45.2), complemented by shell-fish, was a key factor in the subsistence diversification against the declining foraging returns of higher-ranked resources, mainly red deer (Davis and Detry 2013), and it required complex technologies and composite tools to

reduce costs and increase capture rates. To evaluate fishing (Marques-Gabriel 2015) in the subsistence of the Late Mesolithic coastal groups (Fig. 45.2), it is useful to observe the ichthyological taxa from layer 3 of Samouqueira I, located in the same ecological setting of Vale Marim I at the distance of 10 km (Fig. 45.1). The layer is dated by ICEN-729 on marine shells to 7520±60 BP and calibrated to 6181–5906 cal BC at 95 percent confidence using the marine calibration curve 09 Δ R=0 (Soares and Tavares da Silva 2004, Table 3).

The site of Vale Marim I

Ecological setting and chronology

Vale Marim I is a large open-air site (about 1 ha) in the Sines Municipality, located on the southern slope of the igneous hill of Chãos, facing S. Torpes Bay (Tavares da Silva and Soares 1981). Today, the site is overlooking the ocean, but in the early phase of the Middle Holocene, it was located about 1 km away from the coast (Fig. 45.1). The site has several residential units, and the excavated area (260 square metres) corresponds to one of them. The sandy cultural layer, due to its high acidity, did not preserve organic materials, with the exception of charcoal and gilthead molar teeth, which highlights the importance of fishing, as already indicated.

The anthracological analysis by Paula Queiroz and José Mateus (unpublished report) revealed the existence of littoral pinewoods (*Pinus pinea*) in the archaeological site's surroundings. *Pinus pinea* is the overwhelmingly predominant species, well adapted to warm and dry atmospheric conditions of the Mediterranean climate, confirmed by the presence of *Olea* sp. In more exposed and windy areas (Westerlies), there was *Pinus pinaster*. *Pinus sylvestris* was abundant in the region during the cooler Tardiglacial climatic conditions but then became very residual.

The archaeological layer has been dated by three radiocarbon measurements on charcoal samples (Beta-417016, 7180±30 BP; Beta-373853, 7170±40 BP; Beta-417015, 7020±30 BP), which together cover a calibrated timespan of 6075–5840 cal BC at 95 percent confidence.

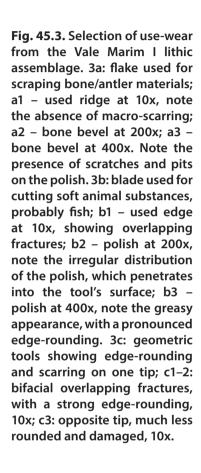
Lithic industry

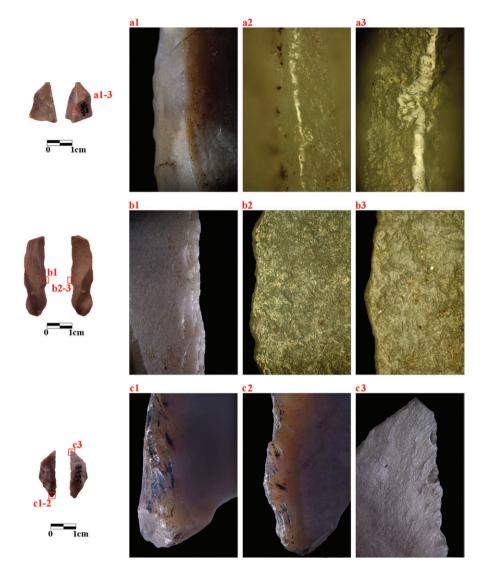
A random sample of 1321 artefacts has been analyzed from a total assemblage of 8900 flaked lithics, 7614 of which are from the curated technological subsystem on chert raw materials. The analyzed sample is quite representative of the variability of the curated technological sub-system. Lithics were widely distributed across the entire excavated area (Sectors F8, F9, G8, G9, G10, H9). The production of lithic artefacts was concentrated close to some hearths where cores and schist chisels were found. Lithic blanks were produced on site by reducing small, non-local chert cores. All operational phases of the production sequence are represented. Despite this, the overall low cortical/ non-cortical ratio indicates an emphasis on the later stages of core-reduction and tool-production at the site. This raw material originated from nodular sources mostly from S. Luis Hill (acid siliceous-volcanic complex formation of Cercal) about 30 km from the site (Oliveira 1984).

Chert cores are mostly bladelet cores. They are in general single-platformed with a prismatic (conical) shape, reduced to a single-face. The platform type is cortical, non-faceted or finely faceted. Debitage products are mostly bladelets (average width: 7–9 mm; average thickness: 2–3 mm). Standardization in the process of tool blank production, which

included decreasing the variation in bladelet size/shape and increasing investment in core preparation, could be used as a means of reducing tool production and maintenance costs. From a typometric point of view, no differences have been noted between unused and used bladelets. Despite this, from a technological point of view, it is clear that the most regular blanks, the parallel-sided bladelets with a straight profile (mostly trapezoidal, but also with triangular cross-sections) were preferentially used for trapeze production, while cutting tools were often made on bladelets with more concave profiles, often cortical ones and/or those with less regular edges. Flakes revealed some differences between unused (average width: 11.4-16.4 mm; average thickness: 3.4-5.9 mm) and used blanks (average width: 14.8-22.2 mm; average thickness: 5-8.2 mm). Flake blanks were mainly used for scraping activities employing edges with obtuse angles, such as naturally steep edges, fractures, and ridges. Edge-retouching is always minimal. All but two of the geometrics were made on bladelet blanks. Vale Marim I, like other Late Mesolithic base camps produced a geometric-based tool assemblage, dominated by trapezes, using microburin technique (Soares 1995; Vierra 1992). In some cases, asymmetrical trapezes have a shape similar to a trapèze de Vielle (Barrière et al. 1969). Another common asymmetrical trapeze type has a concave small truncation while the long one is quite straight. There is also a trapeze type with a small base slightly retouched, which seems to mark the transition to the segment shape, the type that becomes dominant in the Early Neolithic.

The use-wear analysis has been carried out employing a stereoscopic microscope (from 5x to 40x) for the analysis of the edge-scarring patterns, and a reflected-light microscope (from 50x to 400x) for the analysis of the micro-features (Mazzucco et al. 2015). In the selected sample, 132 used (or active) zones were detected, leaving a high percentage of unused blanks. Even if in some cases the scarce development of the traces could have prevented their recognition through microscopic observation, in general terms, items classified as 'unused tools' should be considered effectively unused. Indeed, we often underestimate our actual capabilities of use-wear trace detection. At Vale Marim I, most of the detected micro-traces were scarcely developed and only clearly recognizable as human-use induced wears at 400x. This means that lithics were rarely used, if the overall number of flaked blanks is considered, but also that they were briefly used, for short working tasks. One possible explanation for this behaviour is that flaking activities mainly took place during intervals of downtime in anticipation of specific peak periods of resource exploitation, eventually following a replacement prior to failure tactic (Kuhn 1989) that seems well-adapted to a foraging strategy directed toward specific target species; however, this tactic would result in an overproduction of potentially utilizable blanks in respect to the real needs of the group.





Among used tools, there are traces of functional management on hard materials (n=33): wood (n=13, 9.8 percent), bone (n=9, 6.8 percent), and hard indeterminate (n=11, 8.3 percent). The blanks used are mainly flakes (n=20, 15.2 percent) and bladelets (n=13, 9.8 percent). As stated above, use-wear traces are always little developed, suggesting very short tasks, eventually related to the maintenance and re-sharpening of bone/wood tools. Natural fractures and ridges are commonly used for those tasks, providing very high edge angles for working resistant materials (Fig. 45.3a).

The working of animal and indeterminate soft materials was also recognized mostly on bladelets (n=46, 34.8 percent), and on a portion of the flakes (n=12, 14.4 percent). Observed traces indicate the processing of animal carcasses, while the association of macro edge-rounding and scarring with 'greasy' micro-polish of irregular

distribution and longitudinal striations (Fig. 45.3b) resemble experimental traces produced by fish processing (García and Clemente 2011).

Traces of foraging activities are present on geometric projectiles, with two different types of use-wear: 'canonical' bending/step and burin-like impact fractures, which were probably related to hunting and were observed in 19 cases; and edge and point rounding and scarring, probably due to the use of projectiles as harpoons for fishing, observed on 14 geometric artefacts (Fig. 45.3c). Moreover, several geometric tools (n=16) not showing any wear were recovered, with fresh, undamaged edges and points, confirming that the observed edge-rounding and scarring on the other tools was not due to taphonomic factors, but to human-related uses. More detailed experiments focused on projectile tool functionality are needed to explore the hypothesis of the use of geometric points for harpoon

manufacturing, but it could be envisaged that faced with a lack of more appropriate raw materials, hunters might have used lithics to manufacture fishing gear.

Discussion

The use-wear associated with the working of soft animal materials is dominant (41.1 percent), highlighting the importance of animal substance processing (for storage?). Traces of bone- and wood-working are found in low frequencies. Projectile tools played an important role (25 percent), corresponding to intense foraging activities, apparently balanced between hunting and fishing. Yet, the scarcity of hide-working activities is not compatible with an emphasis on hunting, and this finding also corresponds to the use-wear data obtained from other Late Mesolithic assemblages (Perales 2015; Philibert 2002). To the contrary, fishing might have been the main economic activity, which is also supported by the fact that the scarce faunal remains preserved at the site were fish teeth (Sparus aurata), even though mammal bones are much more resistant to taphonomic agents and soil acidity.

Another question concerning the interpretation of this site is about its seasonality. Could it be a summer fishing camp? Or a base camp occupied year-round? Once again, the limited size of the preserved charcoal assemblage limits our interpretation. However, the gathering of pine wood and even pinecones of *Pinus pinea* (for the collection of pine nuts?) might suggest the occupation of the site not only during summer, but also during the fall season.

Conclusion

Combining the zooarchaeological information from Samouqueira I with the results of lithic use-wear analysis of Vale Marim I, it is likely that on the Alentejo coast the first communities of true fishermen developed at the end of the seventh and during the first half of the sixth millennium cal BC. The increasing subsistence dependency on intense fishing might have been a key factor for the evident territorial and semi-sedentary behaviour of the Late Mesolithic groups, facilitating the earliest assimilation of Neolithic innovations on the south-western coast compared to the rest of the Portuguese territory (Soares 1997). This hypothesis requires and inspires more research to further explore Late Mesolithic technological and subsistence systems.

References

- Binford, L. R. (1980) Willow smoke and dogs' tails: Hunter-gatherer settlement systems and archaeological site formation. *American Antiquity* 45, 4–20.
- Davis, S. and C. Detry (2013) Crise no Mesolítico: evidências zooarqueológicas. *Arqueologia em Portugal. 150 Anos*, 297–309. Lisboa, Associação dos Arqueólogos Portugueses.

- Dias, J. A., A. Rodrigues, and F. Magalhães (1997) A evolução da linha do costa, desde último máximo glaciário até à actualidade: síntese dos conhecimentos. Estudos do Quaternário I, 53–66.
- Freitas, M. C., C. Andrade, F. Rocha, C. Tassinari, J. M. Munhá, A. Cruces, J. Vidinha, and C. M. Silva (2003) Lateglacial and Holocene environmental changes in Portuguese coastal lagoons: 1. The sedimentological and geochemical records of the Santo André coastal area (SW Portugal). *The Holocene* 13(3), 433–46.
- Freitas M. C. (2012) Holocene paleoenvironmental evolution of the Aljezur alluvial plain (SW Portuguese coast). *Quaternary International* 279–280, 151.
- Marques-Gabriel, S. (2015) *La ictiofauna del Holoceno Inicial y Médio de Portugal*. Unpublished PhD thesis, Facultad de Ciências, University Autónoma de Madrid.
- García, V. and I. Clemente-Conte (2011) Procesando pescado: reproducción de las huellas de uso en cuchillos de sílex atribuibles al trabajo de pescado. In A. Morgado, J. Baena, and D. García (eds.) *La investigación experimental aplicada a la arqueología*, 163–9. Granada, Universidad de Granada.
- Barrière, Cl., R. Daniel, H. Delporte, M. Escalon de Fonton, R. Parent, abbé J. Roche, J.-G. Rozoy, J. Tixier, and Ed. Vignard (1969) Epipaléolithique-Mésolithique: Les Microlithes Géometriques. Bulletin de la Société Préhistorique Française 66, 355–66.
- González Morales, M. R. and J. Arnaud (1990) Recent research on the Mesolithic in the Iberian Peninsula: Problems and perspectives. In P. Vermeersch and P. Van Peer (eds.) *Contributions to the Mesolithic in Europe*, 451–61. Leuven, Leuven University Press.
- Kuhn, S. L. (1989) Hunter-gatherer foraging organization and strategies of artifacts replacement and discard. In D. S. Amick and R. P. Mauldin (eds.) *Experiments in lithic technology* (British Archaeological Reports Int. Ser. 528), 33–47. Oxford, Archaeopress.
- Mazzucco, N., I. Clemente-Conte, E. Gassiot, and J. F. Gibaja (2015) Insights into the economic organization of the first agro-pastoral communities of the NE of the Iberian Peninsula: A traceological analysis of the Cueva de Chaves flaked stone assemblage. *Journal of Archaeological Science: Reports* 2, 353-66.
- Meillasoux, C. (1987) Mujeres, graneros y capitales. México, Siglo XXI.
- Oliveira, J. (1984) *Carta Geológica de Portugal: Notícia Explicativa da Folha 7.* Lisboa, Serviços Geológicos de Portugal.
- Perales, U. (2005) Traceología de la industria lítica de Atxoste (Alava): Aproximación a la gestión económico-social del asentamiento en el final del mesolítico e inicios del neolítico. Unpublished PhD thesis, Universidad del País Vasco, Departamento de Geografía, Prehistoria y Arqueología.
- Philibert, S. (2002) Les derniers 'Sauvages'. Territoires économiques et systèmes techno-fonctionnels mésolithiques (British Archaeological Reports Int. Ser. 1069). Oxford, Archaeopress.
- Reis, H. (2013) O povoamento do Mesolítico Final e Neolítico Antigo do vale do Mira, no seu contexto regional. Master dissertation, Universidade de Lisboa.
- Ribeiro, C. and P. Terrinha (2005–2007) Anexo. Ocorrências de sílex na zona ocidental da bacia algarvia (Sagres). In J. Soares,

- C. Tavares da Silva, and M. H. Canilh, Matérias-primas minerais e mobilidade logística no Mesolítico da Costa Sudoeste. Os sítios de Samouqueira I e Armação Nova. *Musa. Museus, Arqueologia e Outros Patrimónios* 2, 63–66.
- Ribeiro, C. and P. Terrinha (2007) Formation, deformation and chertification of systematic clastic dykes in a differentially lithified carbonate multilayer. SW Iberia, Algarve Basin, Lower Jurassic. *Sedimentary Geology* 196, 201–15.
- Rowley-Conwy, P. (2015) The Late Mesolithic of southwest Portugal: A zooarchaeological approach to resource exploitation and settlement patterns. In N. Bicho, C. Detry, T. D. Price, and E. Cunha (eds.) *The 150th Anniversary of the Discovery of Mesolithic Shellmiddens*, Vol. 1, 255–72. Newcastle upon Tyne, Cambridge Scholars Publishing.
- Soares, J. (1995) Mesolítico-Neolítico na Costa Sudoeste: transformações e permanências. Actas do 1º Congresso de Arqueologia Peninsular, VI. Trabalhos de Antropologia e Etnologia 35(2), 27–45.
- Soares, J. (1996) Padrões de povoamento e subsistência no Mesolítico da Costa Sudoeste portuguesa. *Zephyrus* 49, 109–24.
- Soares, J. (1997) A transição para as formações sociais neolíticas na Costa Sudoeste portuguesa. In A. Rodríguez Casal (ed.) O Neolítico Atlântico e as Orixes do Megalitismo (Actas do Colóquio Internacional), 587–608. Santiago de Compostela, Consello da Cultura Galega, Universidad de Santiago de Compostela e Unión Internacional das Ciências Prehistóricas e Protohistóricas.
- Soares, J. (2013) Caçadores-recolectores semi-sedentários do Mesolítico do paleoestuário do Sado (Portugal). In J. Soares

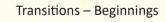
- (ed.) *Pré-História das Zonas Húmidas* (Setúbal Arqueológica 14), 13–56.
- Soares, J. and C. Tavares da Silva (2004) Alterações ambientais e povoamento na transição Mesolítico-Neolítico na Costa Sudoeste. In A. A. Tavares, M. J. F. Tavares, and J. L. Cardoso (eds.) Evolução geohistórica do litoral português e fenómenos correlativos: Geologia, História, Arqueologia e Climatologia, 397–423. Lisboa, Universidade Aberta.
- Soares, J., C. Tavares da Silva, and M. H. Canilho (2005–07) Matérias-primas minerais e mobilidade logística no Mesolítico da Costa Sudoeste. Os sítios de Samouqueira I e Armação Nova. *Musa. Museus, Arqueologia e Outros Patrimónios* 2, 47–62.
- Tavares da Silva, C. and J. Soares (1981) Pré-história da Área de Sines. Lisboa, Gabinete da Área de Sines.
- Tavares da Silva, C. and J. Soares (1997) Economias costeiras na Pré-história do Sudoeste Português. O concheiro de Montes de Baixo. *Setúbal Arqueológica* 11–12, 69–108.
- Testart, A. (1982) The significance of food storage among hunter-gatherers: Residence patterns, population densities, and social inequalities. *Current Anthropology* 23(5), 5223–537.
- Vanney, J-R. and D. Mougenot (1981) La plate-forme continental du Portugal et les Provinces adjacentes: Analyse geomorphologique. Lisboa, Memórias dos Serviços, Serviços Geológicos de Portugal.
- Vierra, B. J. (1992) Subsistence Diversification and the Evolution of Microlithic Technologies: A Study of the Portuguese Mesolithic. Unpublished PhD thesis, University of New Mexico.

Foraging Assemblages is the publication of the proceedings of the Ninth International Conference on the Mesolithic in Europe, held in Belgrade in September 2015. The two volumes of these proceedings gather 121 contributions on Mesolithic research in Europe, covering almost every corner of the continent. The book presents a cross-section of recent Mesolithic research, with geographic foci ranging from the Mediterranean to Scandinavia, and from Ireland to Russia and Georgia. The papers in the volumes cover diverse topics and are grouped into 11 thematic sections, each with an introduction written by prominent Mesolithic experts. The reader will learn about changes in forager lifeways and the colonization of new territories at the end of the Ice Age and the beginning of the Holocene warming; the use of diverse landscapes and resources; climatic instabilities that influenced patterns of settlement and subsistence; the organiza-



tion of settlements and dwelling spaces; the formation of regional identities expressed through various aspects of material culture and technologies of artefact production, use, and discard; aspects of social relations and mobility; symbolic, ritual, and mortuary practices; diverse ways in which Mesolithic communities of Europe were transformed into or superseded by Neolithic ways of being; and how we have researched, represented, and discussed the Mesolithic.

Volume 1



Colonization

Landscapes

Settlement

Regional Identities

Volume 2

People in Their Environment

Technology

Social Relations, Communication, Mobility

Rites and Symbols

Transitions – Endings

Representing and Narrating the Mesolithic

